Changes in the Marsh: How the Past is Influencing the Present

Elizabeth Gorrill, Dr. David Burdick (Advisor)

Dept. of Natural Resources, University of New Hampshire

MAWS Annual Meeting, March 2023



Overview – NaMaSTe

- Working as part of the National Marsh Synthesis Team (NaMaSTe) an NSC project
- Overall project goal is to analyze long-term salt marsh monitoring data on a site, reserve, regional and national level
- Working on developing a new vegetation metric to determine salt marsh response to sea level rise by looking at how different regions are responding

NaMaSTe – Metadata Management

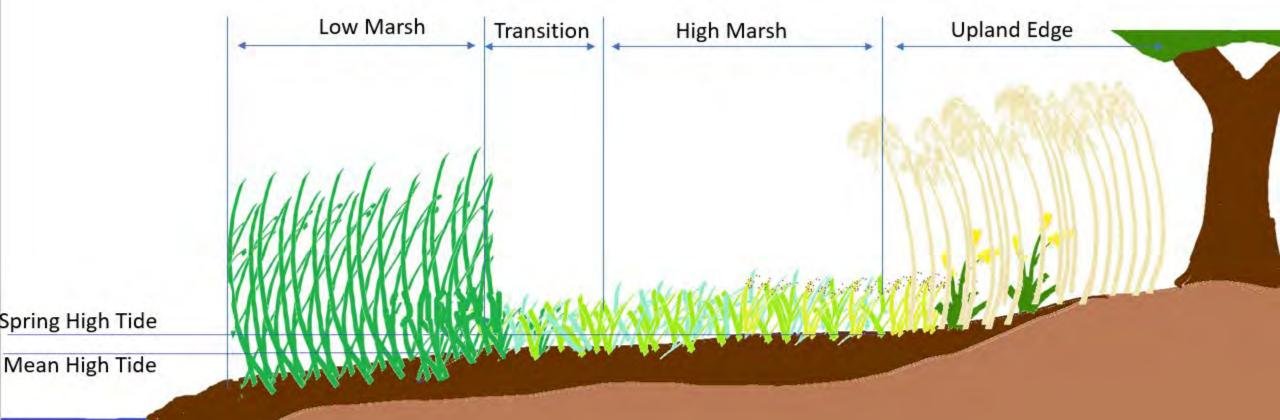
- Meeting 1-on-1 with each reserve to determine methods and reserve-specific conditions
- Determining what data is available and cataloging the available data
- Evaluating what metrics were measured at all reserves with similar enough methods, frequently enough to be analyzed together



NaMaSTe – Key Factors Moving Forward

Mean Low Tide

- After pilot testing analyses it became clear that designating marsh zone for each plot is crucial to determining a change in the marsh vegetation
- Analyses must start at individual sites within reserves and work upwards



NaMaSTe – Wells NERR

Indicator Species Analysis 2011


- Low Marsh Indicator Species:
 - Spartina alterniflora
 - Spartina patens
 - •Suaeda linearis
- High Marsh Indicator Species
 - Plantago
 - Juncus gerardii
 - Bare Ground
- Upland Edge Indicator Species
 - Solidago sempervirens
 - Distichlis spicata
 - Schoenoplectus americanus

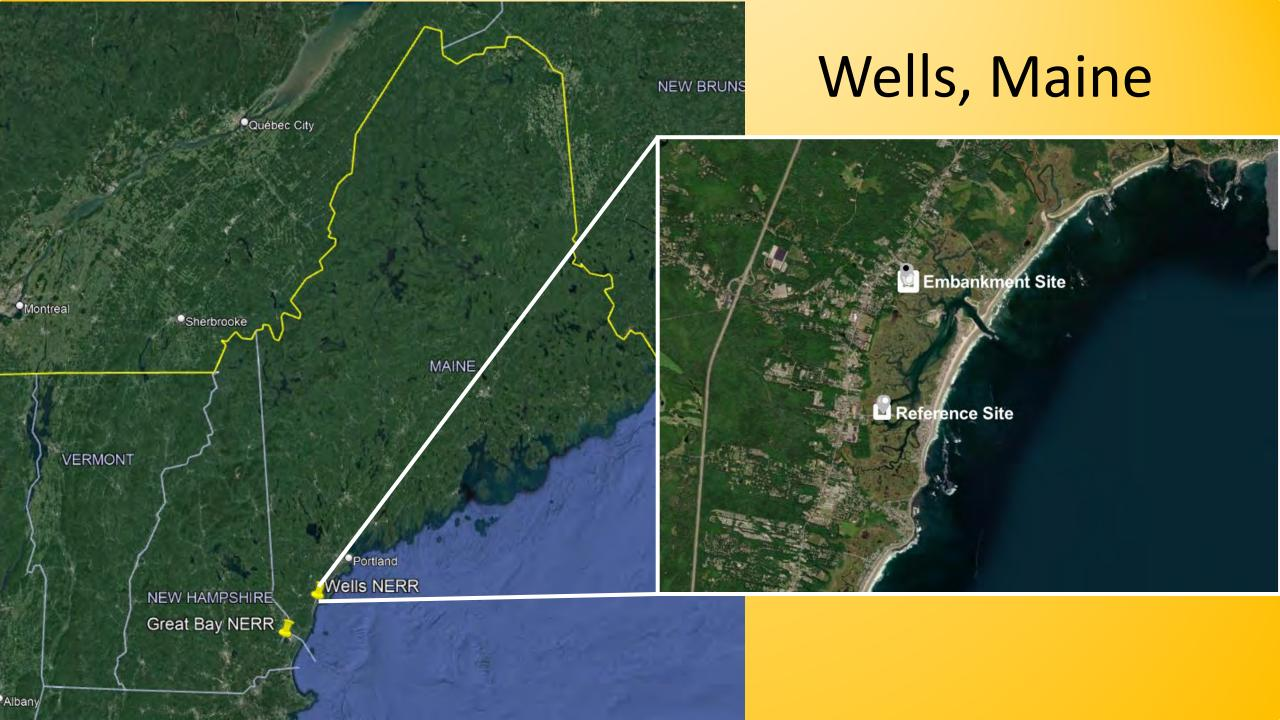
Indicator Species Analysis 2017

- Low Marsh Indicator Species
 - Suaeda linearis
 - Salicornia depressa
 - Atriplex patula
- High Marsh Indicator Species
 - Spartina alterniflora
 - Bare ground
- Upland Edge Indicator
 Species
 - Spartina patens
 - Juncus gerardii
 - Solidago sempervirens

Overview – Historic Agricultural Embankments Impact on Salt Marsh Vegetation and Hydrology

- Embankments were used by farmers in order to farm different parts of the marsh at different salinity regimes.
- Looking to see what impact these embankments have on vegetation and hydrology
- Important step as we look towards salt marsh restoration





Embankments – Wells NERR Sites

Embankment Site

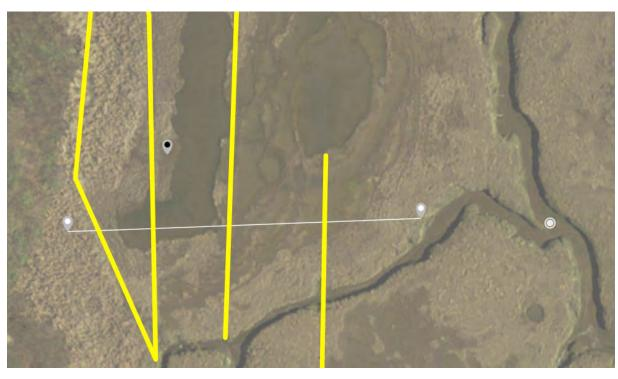


Reference Site




Embankments – Embankment Transects



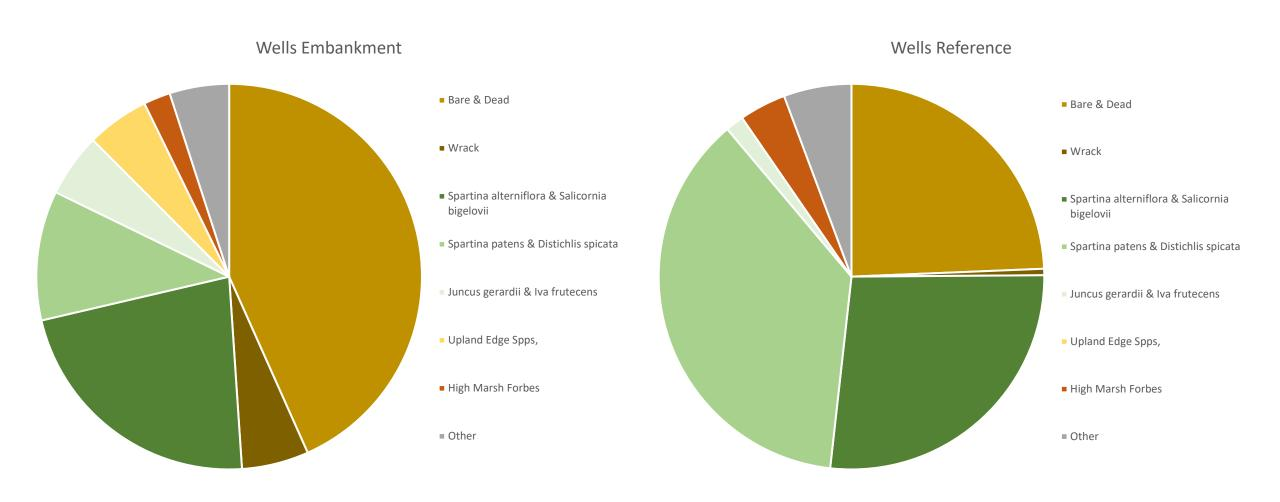


Embankments – Field work & Methods

- Aerial imagery was used to pick out reference and embankment sites
- Transects for vegetation composition and elevation were established
- Temporary monitoring wells and creek monitoring stakes were installed with Onset HOBO water level recorders

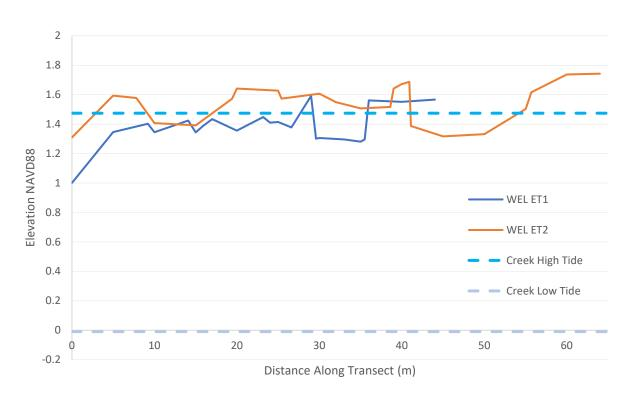


Embankments – Vegetation Results

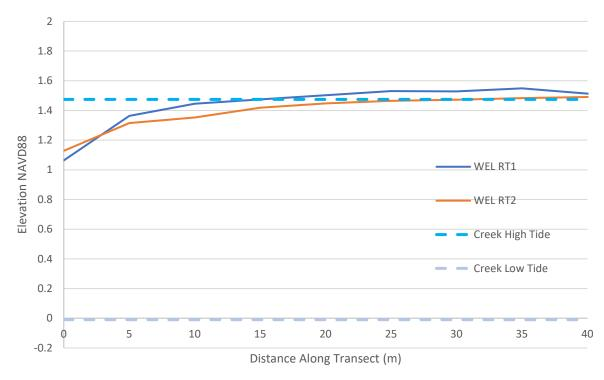


Embankments – Hydrology Results

Wells Embankment Transects Flevation Profiles

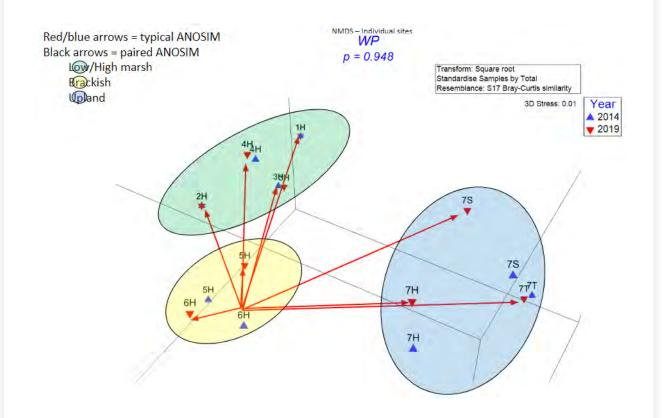


Wells Reference Transects Elevation Profiles



Next Steps - NaMaSTe

- Begin working with data in NaMaSTe format to create R-code
- Focus on transition zones and changes within plots that are on the edge of zones
- Develop vegetation metric for each region




Next Steps - Embankments

- Multivariate analyses of vegetation data and incorporating elevation data into vegetation analyses
- Incorporate salinity data into hydrological analyses











Funding

- Maine Association of Wetland Scientists
- Coastal Habitat Restoration
 Team
- UNH Department of Natural Resources
- NH Sea Grant Graduate Research Fellowship

Fieldwork and Assistance

- Dr. Jason Goldstein (Wells NERR)
- Jenny Gibson (UNH)
- Lauren White (UNH)
- Emily Dutton (UNH)
- Liam Howard (Partner)
- David Gorrill (Dad)